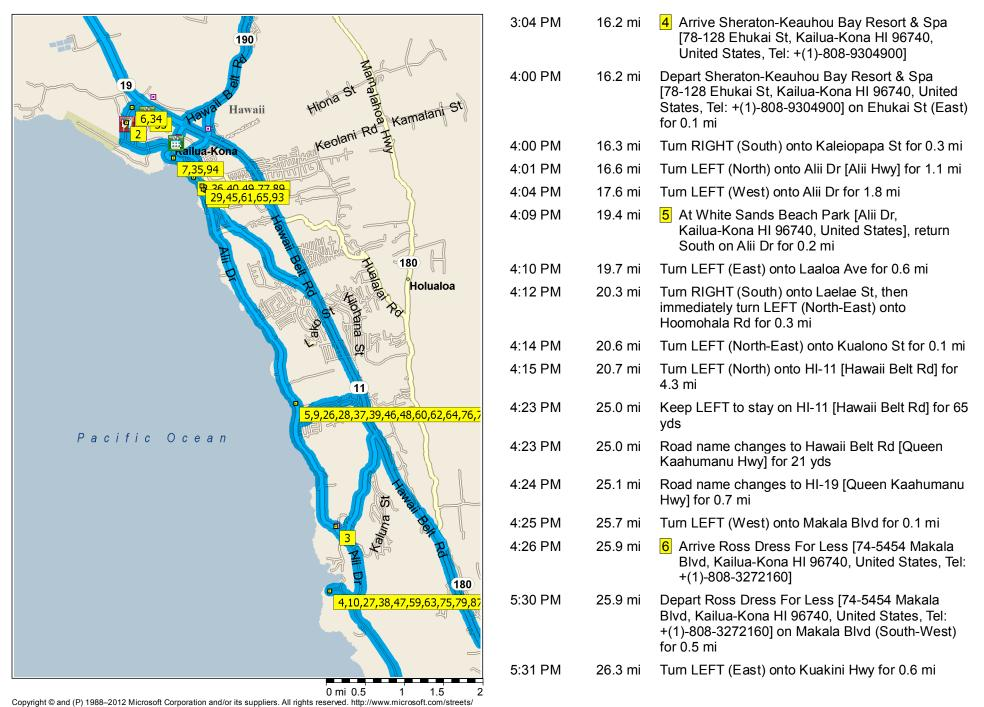
Hawaii Big Island Travels 2015

1152.7 miles; 6 days, 21 hours, 47 minutes

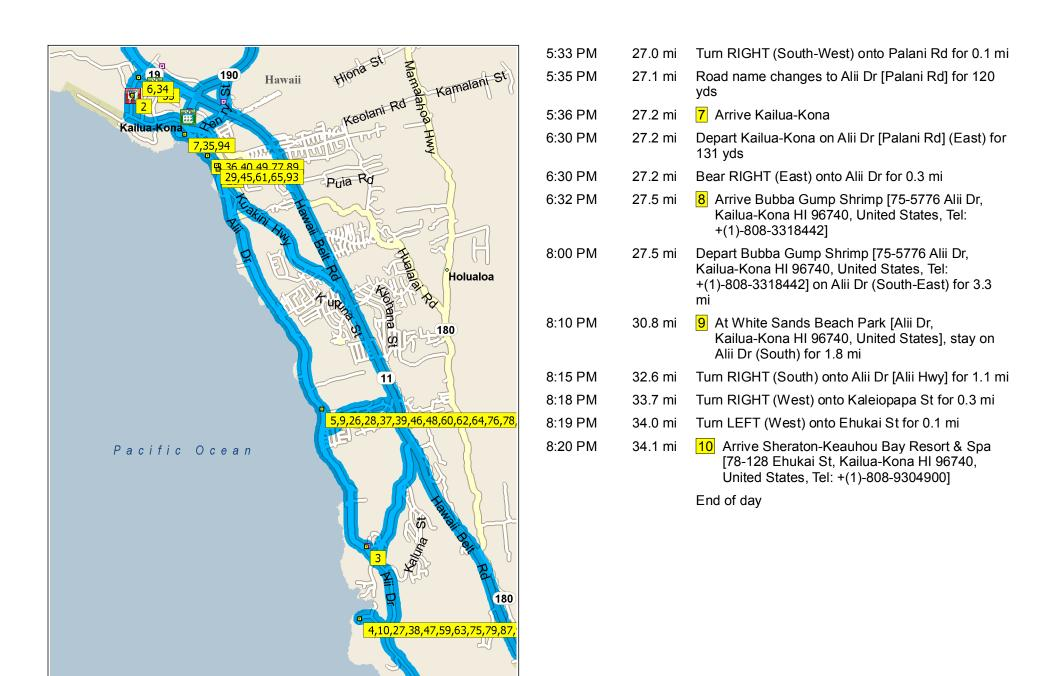


Copyright © and (P) 1988–2012 Microsoft Corporation and/or its suppliers. All rights reserved. http://www.microsoft.com/streets/
Certain mapping and direction data © 2012 NAVTEQ. All rights reserved. The Data for areas of Canada includes information taken with permission from Canadian authorities, including: © Her Majesty the Queen in Right of Canada, © Queen's Printer for Ontario. NAVTEQ and NAVTEQ ON BOARD are trademarks of NAVTEQ. © 2012 Tele Atlas North America, Inc. All rights reserved. Portions © Copyright 2012 by Woodall Publications Corp. All rights reserved.





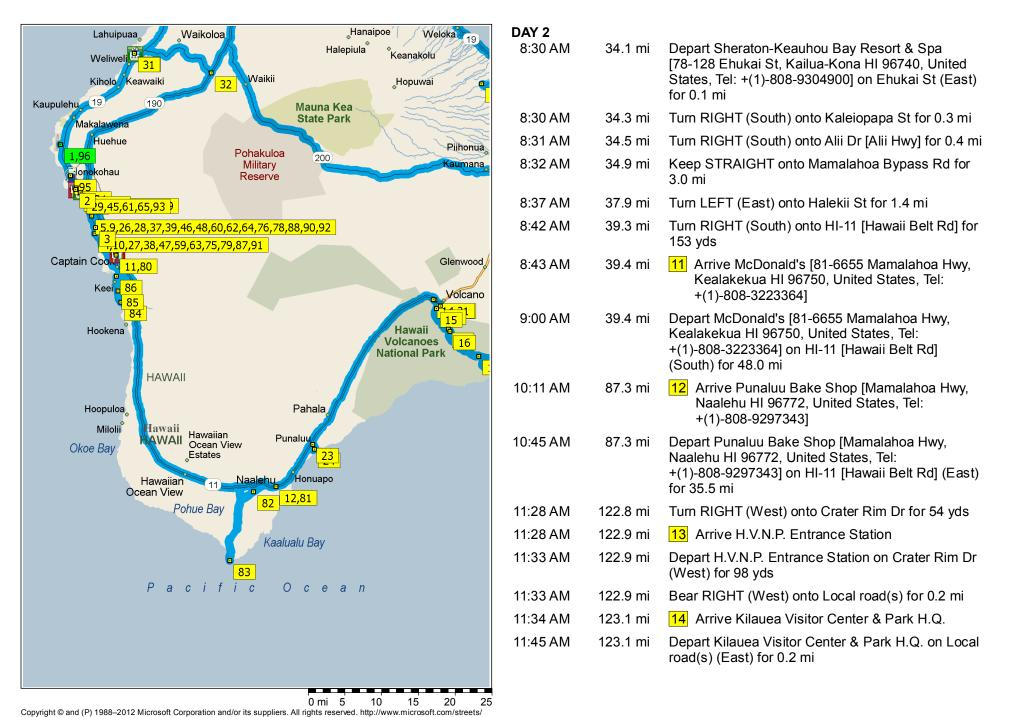
Certain mapping and direction data © 2012 NAVTEQ. All rights reserved. The Data for areas of Canada includes information taken with permission from Canadian authorities, including: © Her Majesty the Queen in Right of Canada, © Queen's Printer for Ontario. NAVTEQ and NAVTEQ ON BOARD are trademarks of NAVTEQ. © 2012 Tele Atlas North America, Inc. All rights reserved. The Data for areas of Canada includes information taken with permission from Canadian authorities, including: © Her Majesty the Queen in Right of Canada, © Queen's Printer for Ontario. NAVTEQ and NAVTEQ ON BOARD are trademarks of NAVTEQ. © 2012 Tele Atlas North America, Inc. All rights reserved. Tele Atlas and Tele Atlas North America are trademarks of Tele Atlas, Inc. © 2012 by Applied Geographic Solutions. All rights reserved. Portions © Copyright 2012 by Woodall Publications Corp. All rights reserved.

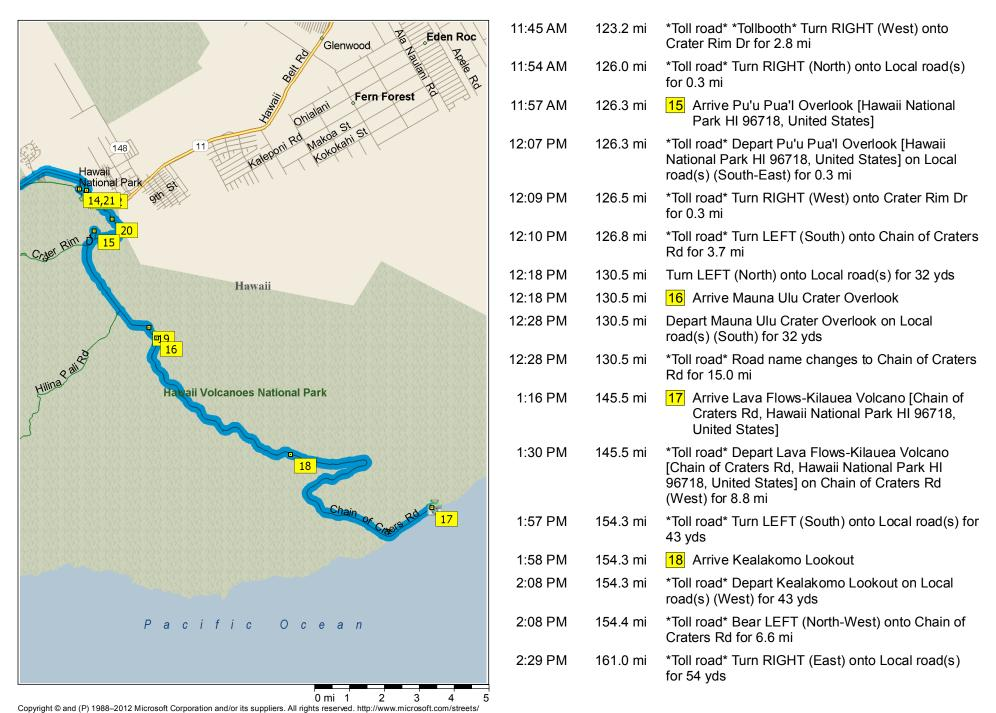


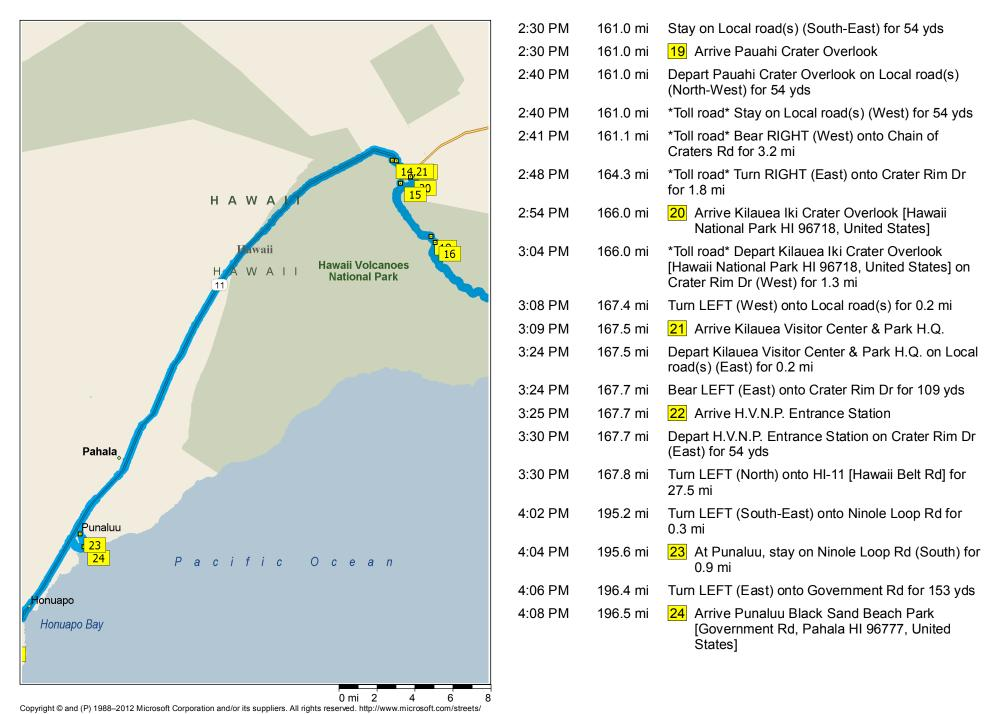
Copyright © and (P) 1988–2012 Microsoft Corporation and/or its suppliers. All rights reserved. http://www.microsoft.com/streets/
Certain mapping and direction data © 2012 NAVTEQ. All rights reserved. The Data for areas of Canada includes information taken with permission from Canadian authorities, including: © Her Majesty the Queen in Right of Canada, © Queen's Printer for Ontario. NAVTEQ and NAVTEQ ON BOARD are trademarks of NAVTEQ. © 2012 Tele Atlas North America, Inc. All rights reserved. Portions © Copyright 2012 by Woodall Publications Corp. All rights reserved.

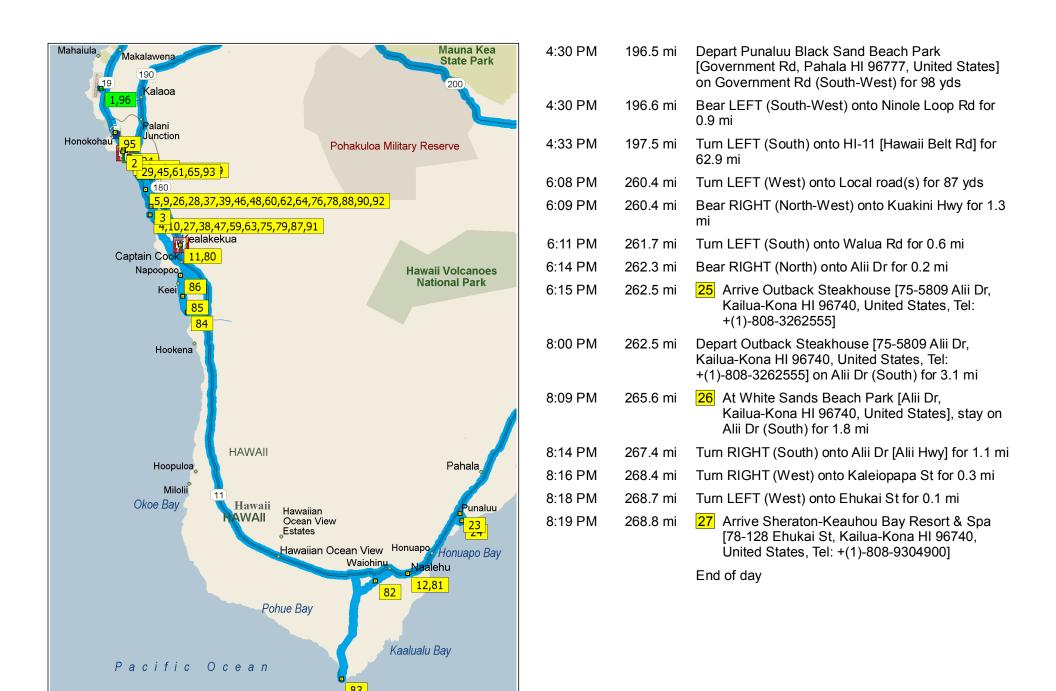
1.5

0 mi 0.5









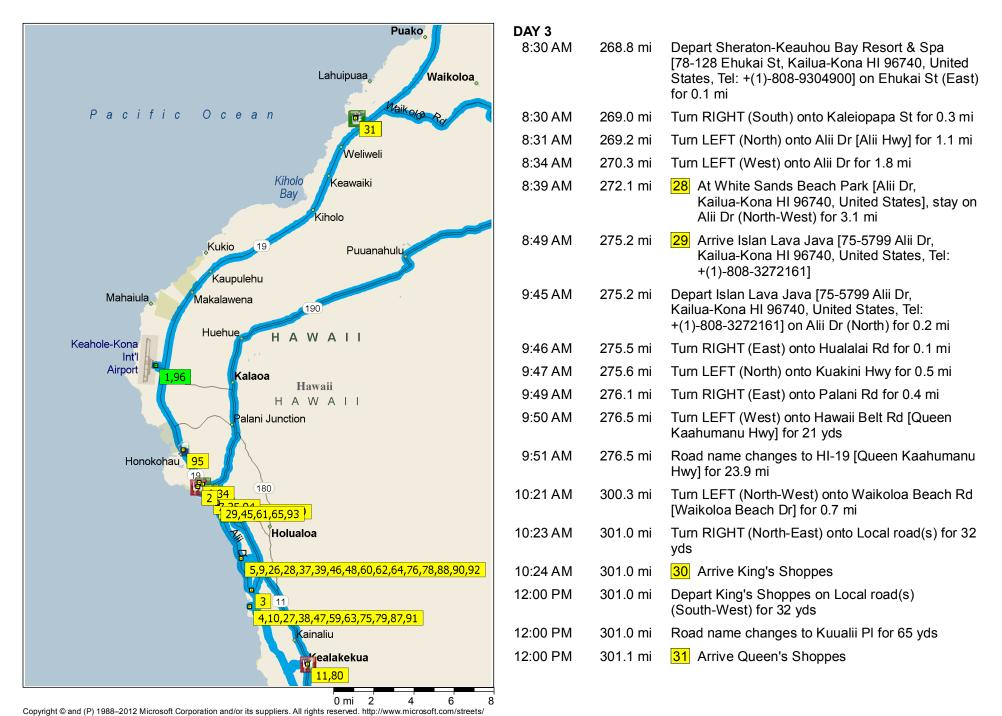
Copyright © and (P) 1988–2012 Microsoft Corporation and/or its suppliers. All rights reserved. http://www.microsoft.com/streets/
Certain mapping and direction data © 2012 NAVTEQ. All rights reserved. The Data for areas of Canada includes information taken with permission from Canadian authorities, including: © Her Majesty the Queen in Right of Canada, © Queen's Printer for Ontario. NAVTEQ and NAVTEQ and NAVTEQ ON BOARD are trademarks of NAVTEQ. © 2012 Tele Atlas North America, Inc. All rights reserved. Portions © Copyright 2012 by Woodall Publications Corp. All rights reserved.

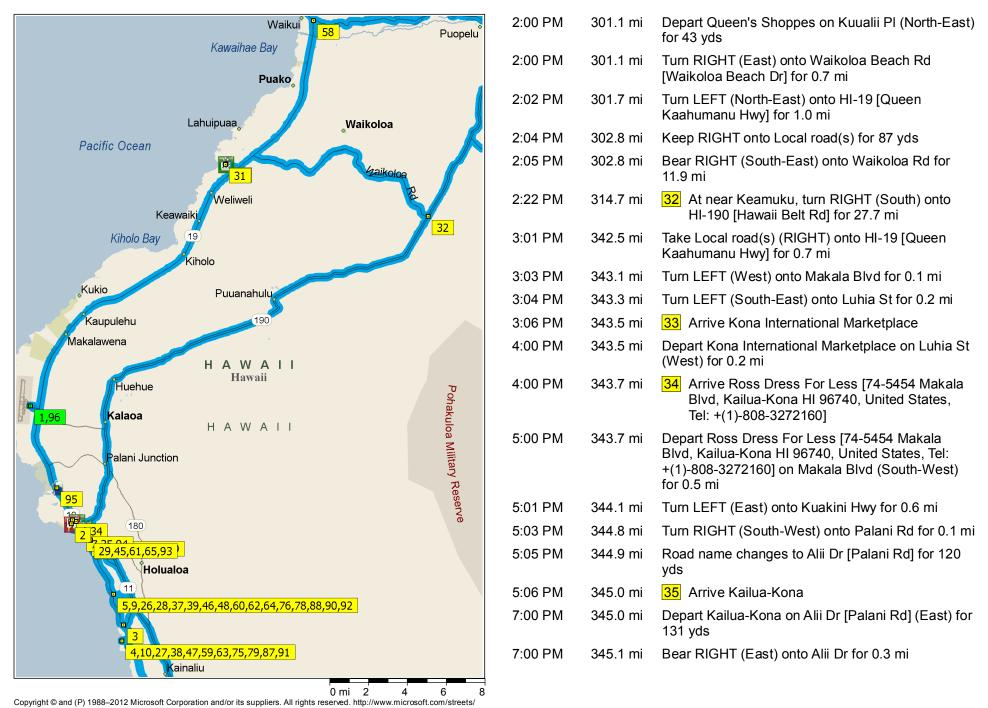
The Data for areas of Canada includes information taken with permission from Canadian authorities, including: © Her Majesty the Queen in Right of Canada, © Queen's Printer for Ontario. NAVTEQ and NAVTEQ and NAVTEQ and NaVTEQ and Polymer trademarks of Tele Atlas, Inc. © 2012 by Applied Geographic Solutions. All rights reserved. Portions © Copyright 2012 by Woodall Publications Corp. All rights reserved.

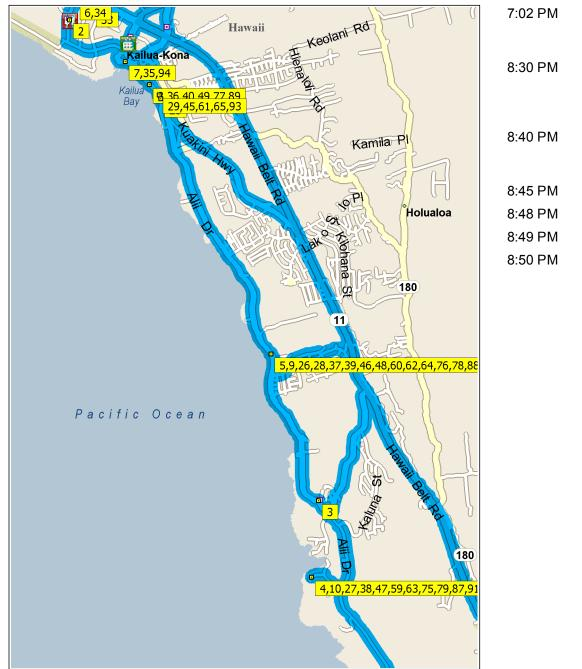
15

10

0 mi



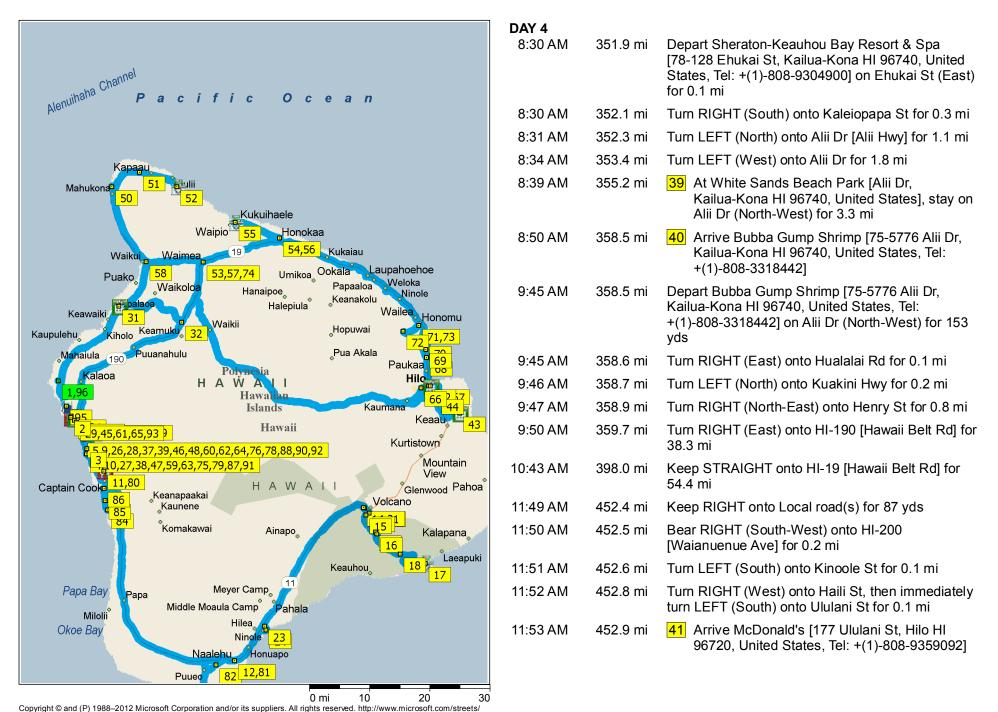


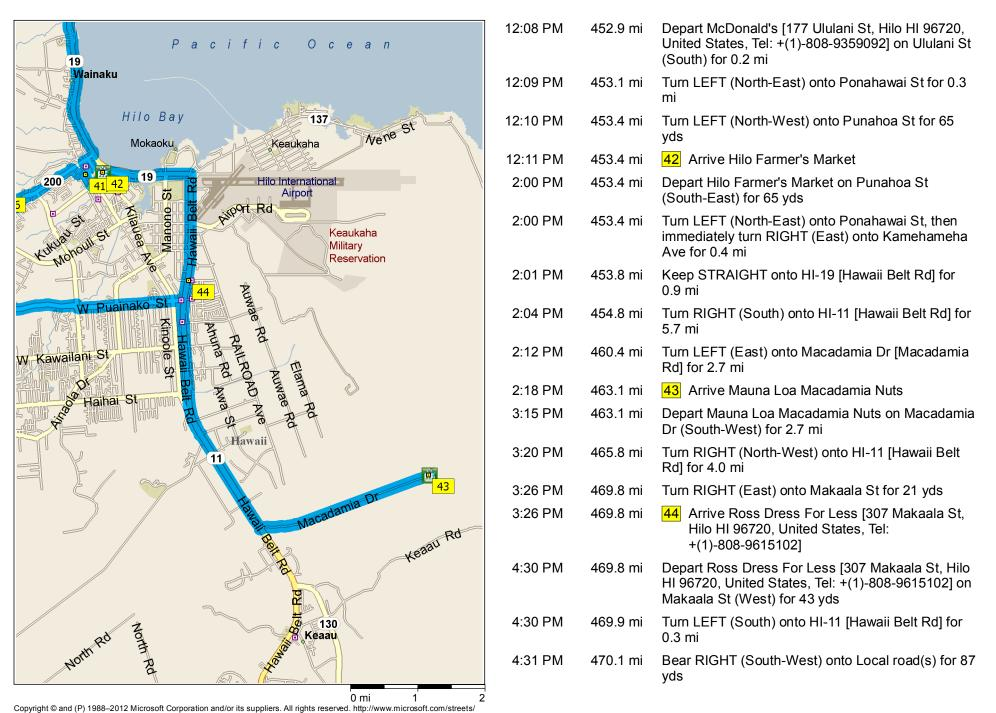


0 mi 0.5

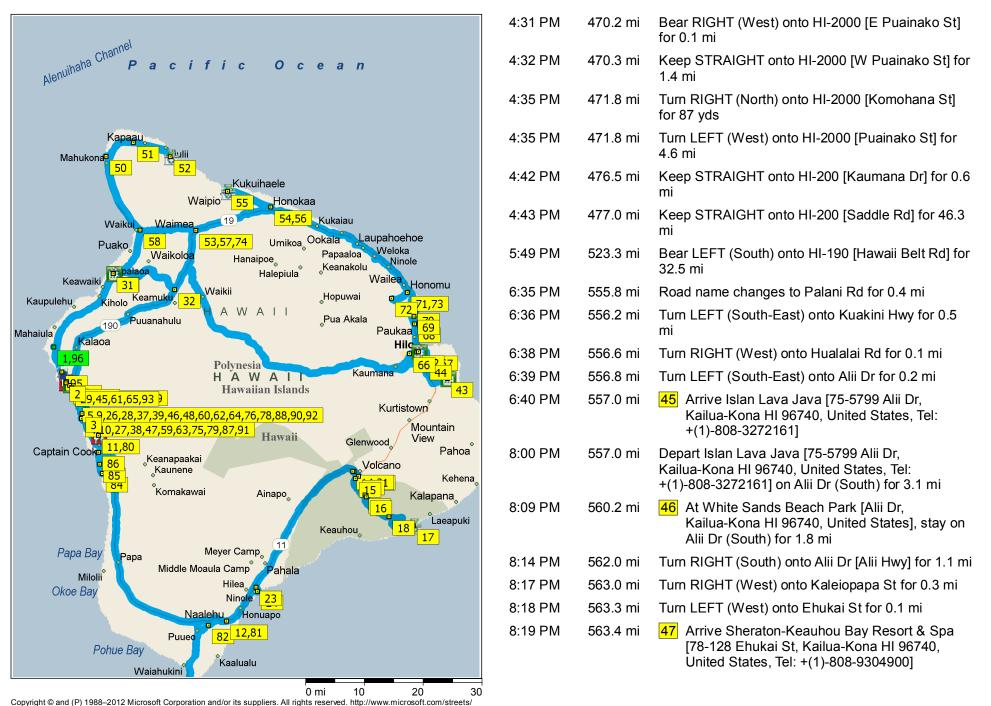
7:02 PM	345.4 mi	36 Arrive Bubba Gump Shrimp [75-5776 Alii Dr, Kailua-Kona HI 96740, United States, Tel: +(1)-808-3318442]
8:30 PM	345.4 mi	Depart Bubba Gump Shrimp [75-5776 Alii Dr, Kailua-Kona HI 96740, United States, Tel: +(1)-808-3318442] on Alii Dr (South-East) for 3.3 mi
8:40 PM	348.7 mi	37 At White Sands Beach Park [Alii Dr, Kailua-Kona HI 96740, United States], stay on Alii Dr (South) for 1.8 mi
8:45 PM	350.5 mi	Turn RIGHT (South) onto Alii Dr [Alii Hwy] for 1.1 mi
8:48 PM	351.5 mi	Turn RIGHT (West) onto Kaleiopapa St for 0.3 mi
8:49 PM	351.8 mi	Turn LEFT (West) onto Ehukai St for 0.1 mi
8:50 PM	351.9 mi	38 Arrive Sheraton-Keauhou Bay Resort & Spa [78-128 Ehukai St, Kailua-Kona HI 96740, United States, Tel: +(1)-808-9304900]
		End of day

1.5



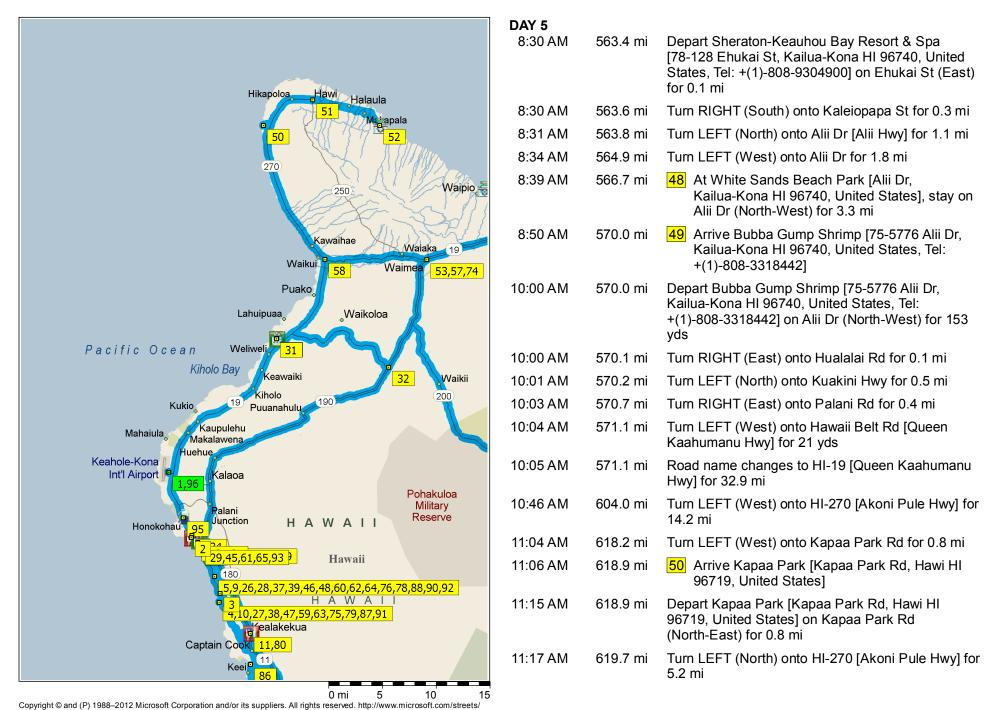


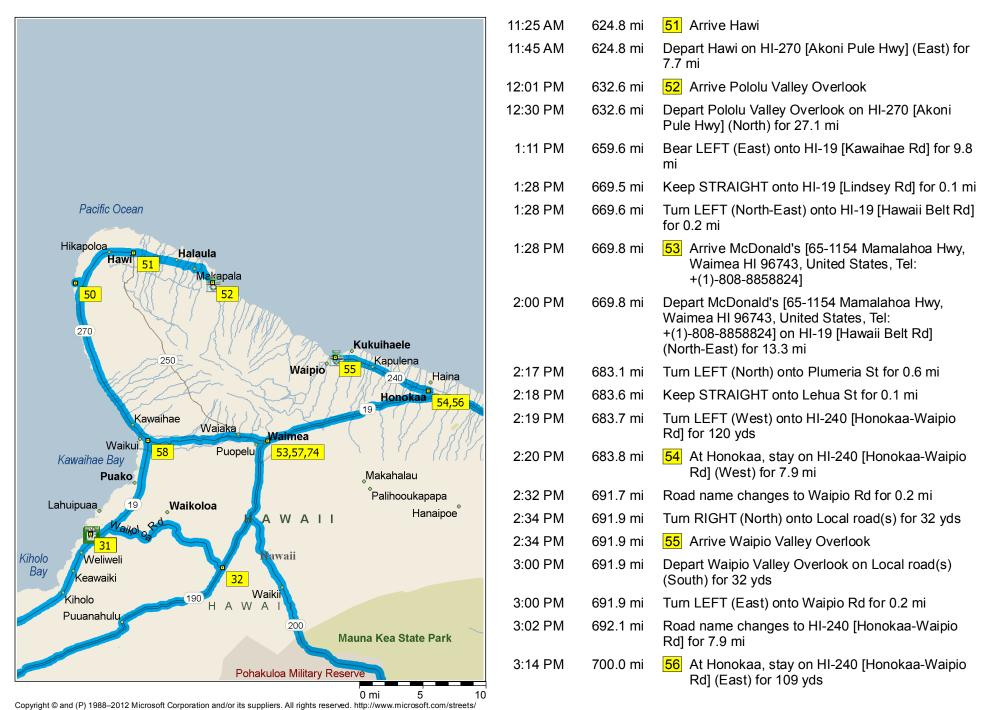
Certain mapping and direction data © 2012 NAVTEQ. All rights reserved. The Data for areas of Canada includes information taken with permission from Canadian authorities, including: © Her Majesty the Queen in Right of Canada, © Queen's Printer for Ontario. NAVTEQ and NAVTEQ ON BOARD are trademarks of NAVTEQ. © 2012 Tele Atlas North America, Inc. All rights reserved. Tele Atlas and Tele Atlas North America are trademarks of Tele Atlas, Inc. © 2012 by Applied Geographic Solutions. All rights reserved. Portions © Copyright 2012 by Woodall Publications Corp. All rights reserved.

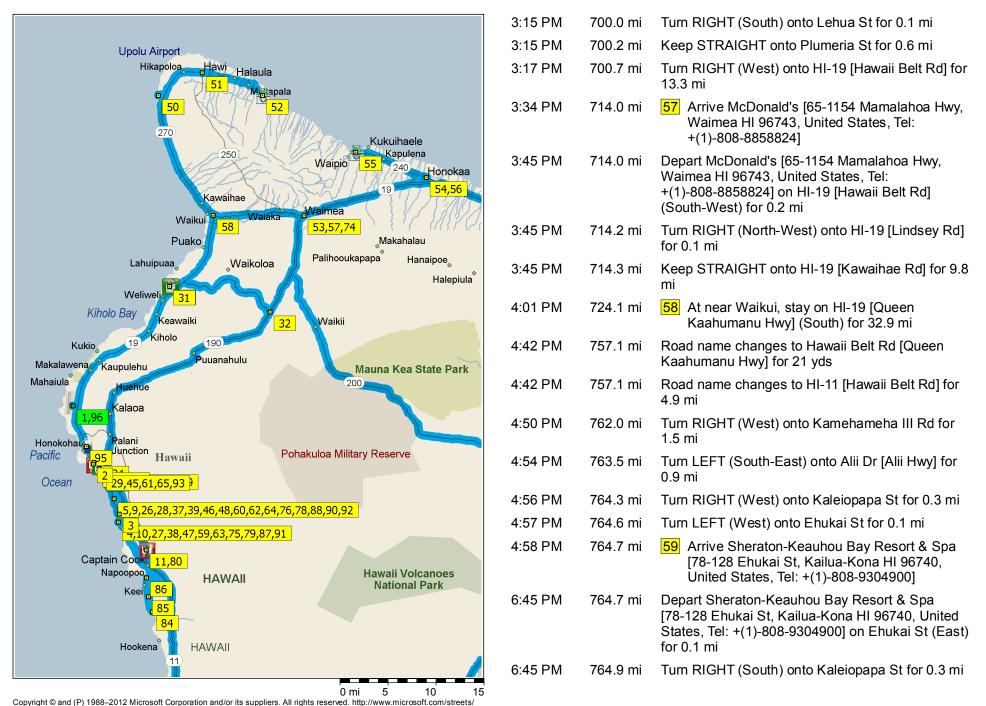


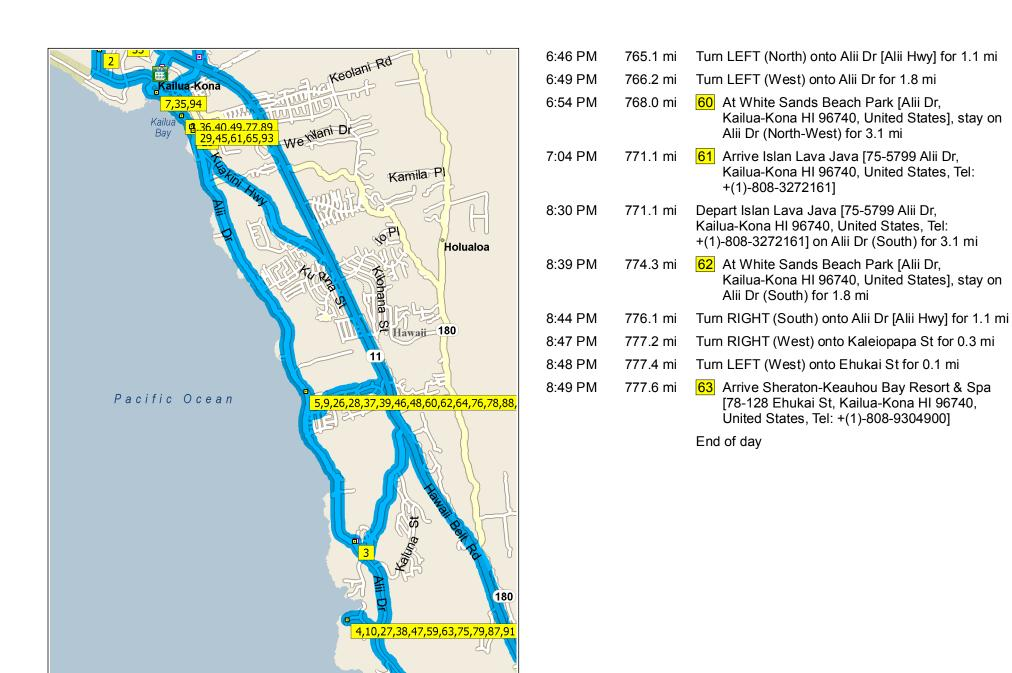
End of day











Copyright © and (P) 1988–2012 Microsoft Corporation and/or its suppliers. All rights reserved. http://www.microsoft.com/streets/
Certain mapping and direction data © 2012 NAVTEQ. All rights reserved. The Data for areas of Canada includes information taken with permission from Canadian authorities, including: © Her Majesty the Queen in Right of Canada, © Queen's Printer for Ontario. NAVTEQ and NAVTEQ on BOARD are trademarks of NAVTEQ. © 2012 Tele Atlas North America, Inc. All rights reserved. Tele Atlas and Tele Atlas North America are trademarks of Tele Atlas, Inc. © 2012 by Applied Geographic Solutions.

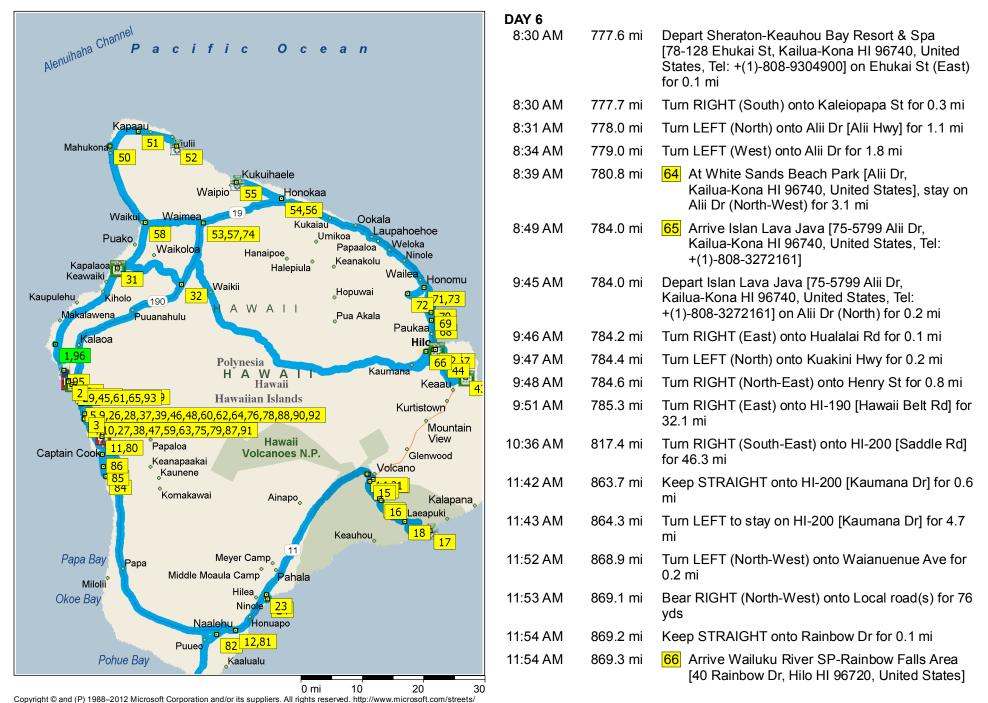
All rights reserved. Portions © Copyright 2012 by Woodall Publications Corp. All rights reserved.

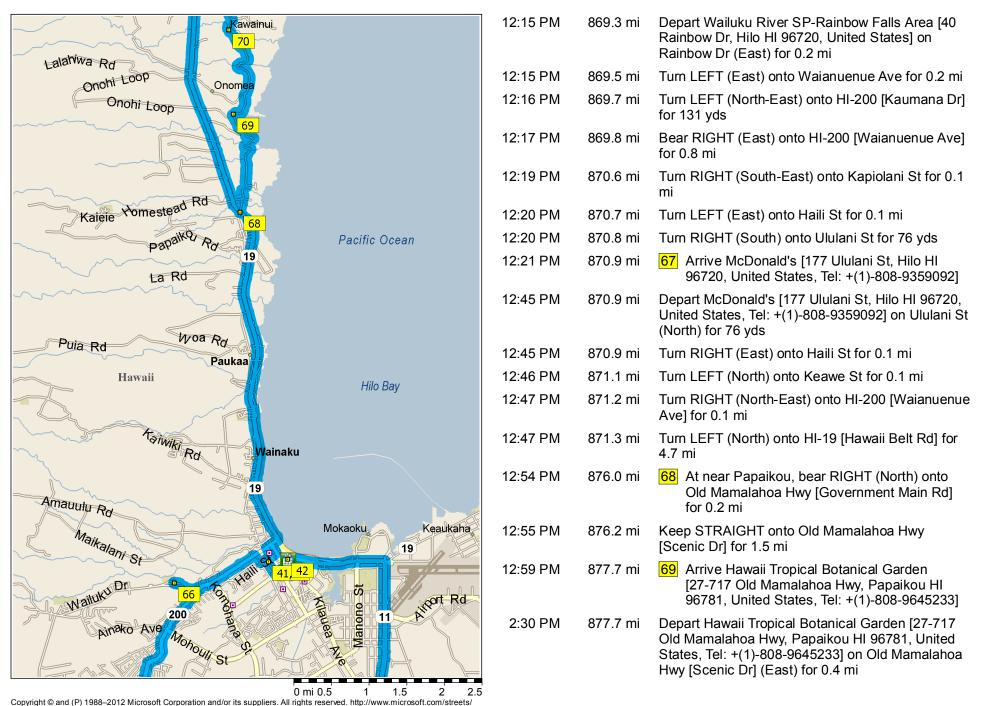
1.5

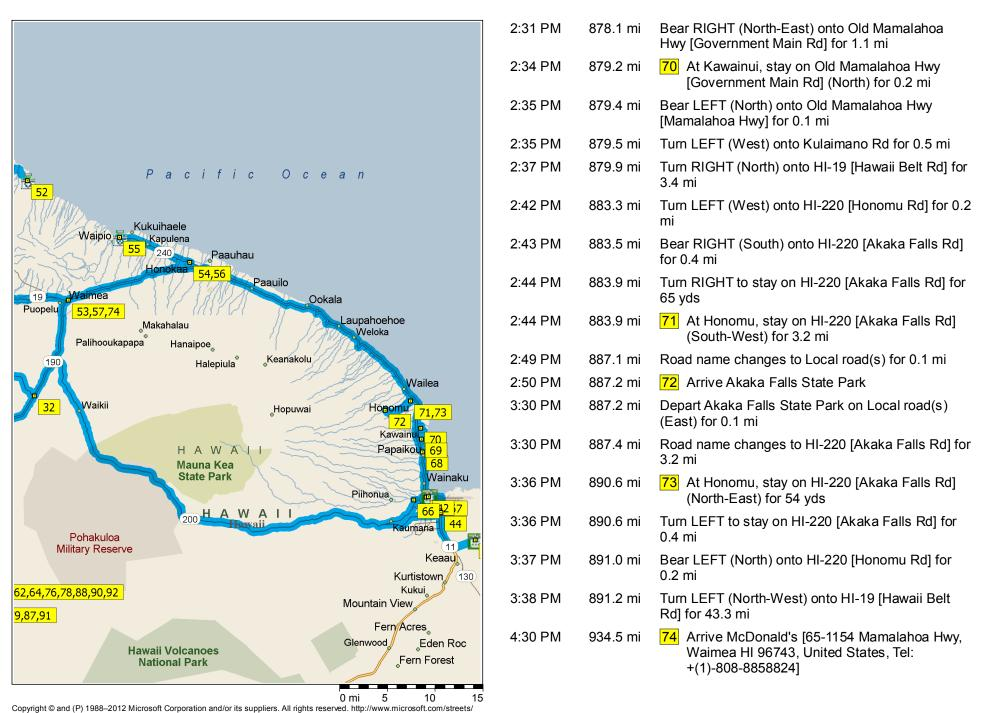
Kuamoo Bay

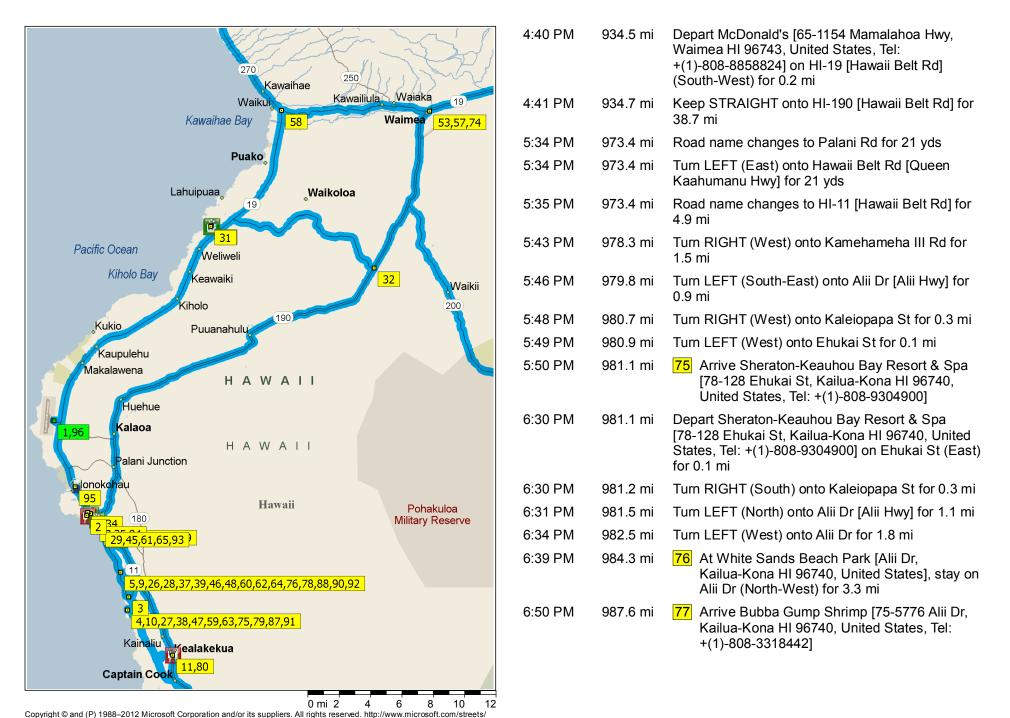
0 mi

0.5







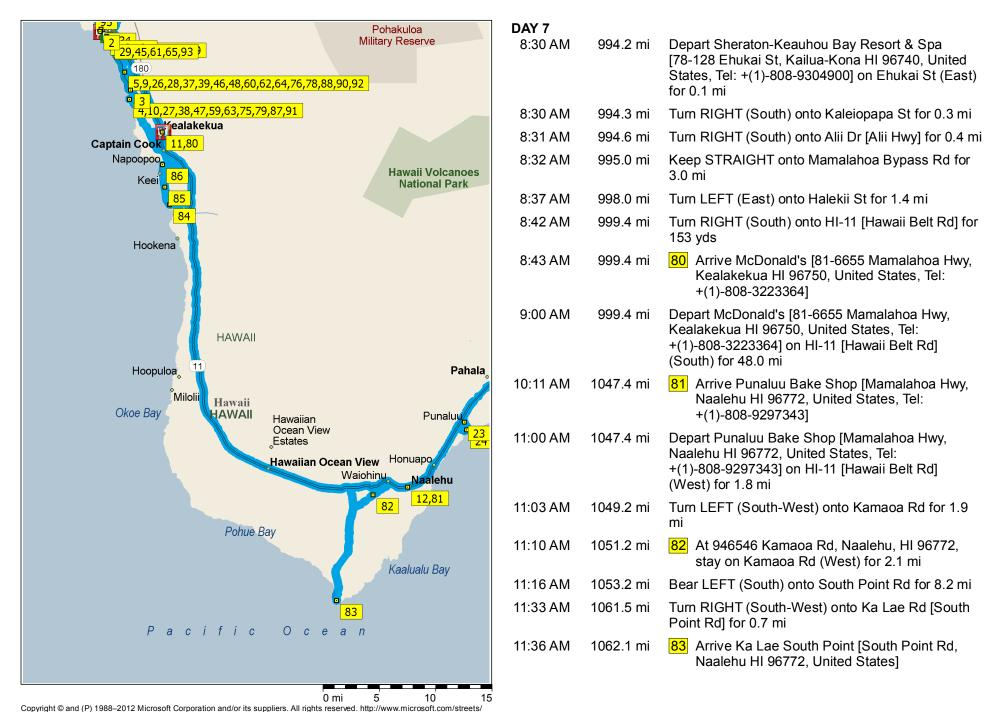


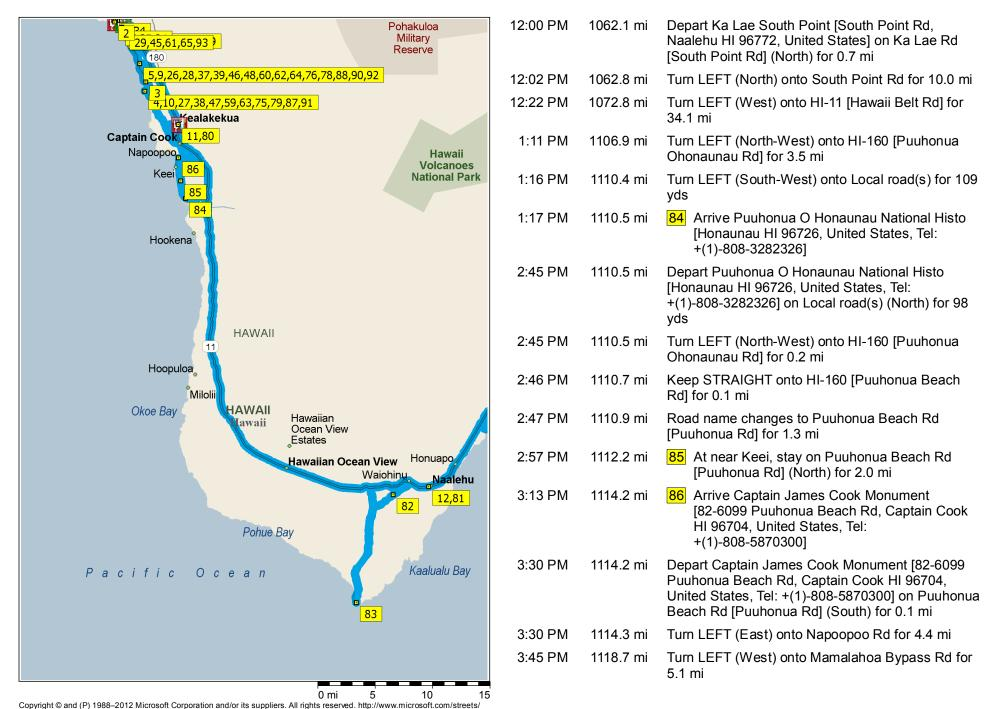


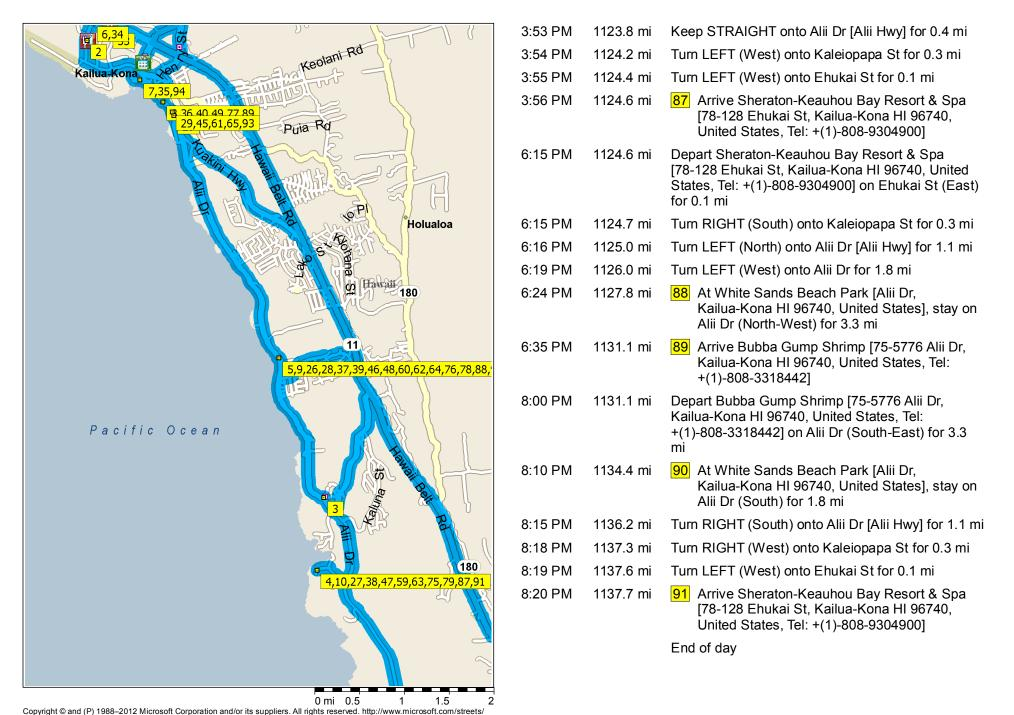
8:15 PM	987.6 mi	Depart Bubba Gump Shrimp [75-5776 Alii Dr, Kailua-Kona Hl 96740, United States, Tel: +(1)-808-3318442] on Alii Dr (South-East) for 3.3 mi
8:25 PM	990.9 mi	78 At White Sands Beach Park [Alii Dr, Kailua-Kona HI 96740, United States], stay on Alii Dr (South) for 1.8 mi
8:30 PM	992.7 mi	Turn RIGHT (South) onto Alii Dr [Alii Hwy] for 1.1 mi
8:33 PM	993.8 mi	Turn RIGHT (West) onto Kaleiopapa St for 0.3 mi
8:34 PM	994.1 mi	Turn LEFT (West) onto Ehukai St for 0.1 mi
8:35 PM	994.2 mi	79 Arrive Sheraton-Keauhou Bay Resort & Spa [78-128 Ehukai St, Kailua-Kona HI 96740, United States, Tel: +(1)-808-9304900]
		End of day

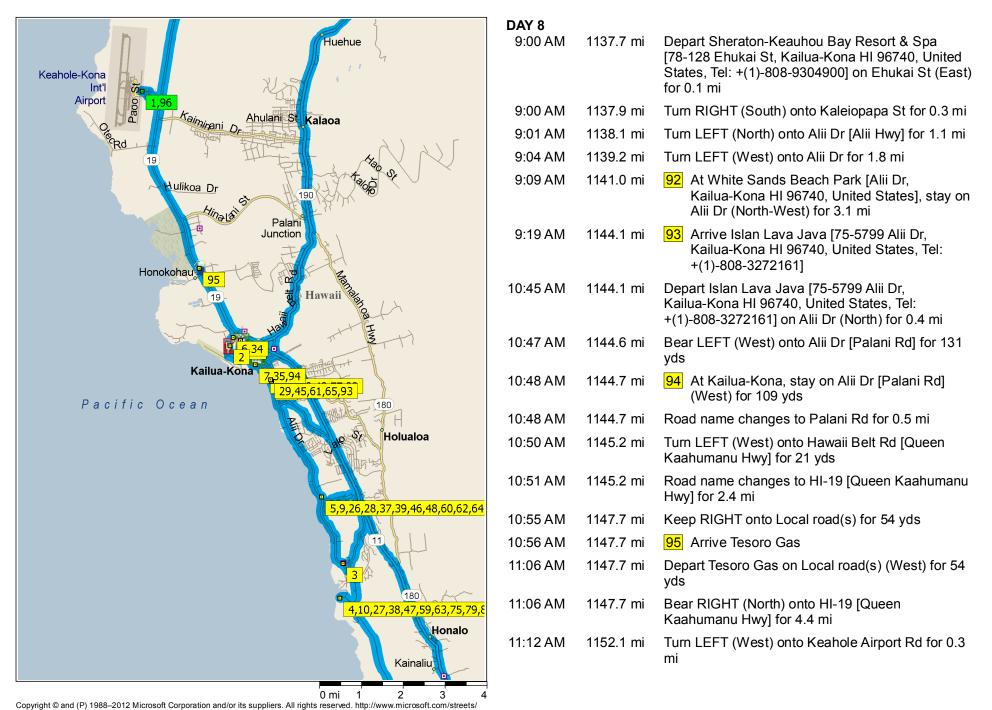
Copyright © and (P) 1988–2012 Microsoft Corporation and/or its suppliers. All rights reserved. http://www.microsoft.com/streets/
Certain mapping and direction data © 2012 NAVTEQ. All rights reserved. The Data for areas of Canada includes information taken with permission from Canadian authorities, including: © Her Majesty the Queen in Right of Canada, © Queen's Printer for Ontario. NAVTEQ and NAVTEQ ON BOARD are trademarks of NAVTEQ. © 2012 Tele Atlas North America, Inc. All rights reserved. Tele Atlas North America are trademarks of Tele Atlas, Inc. © 2012 by Applied Geographic Solutions.

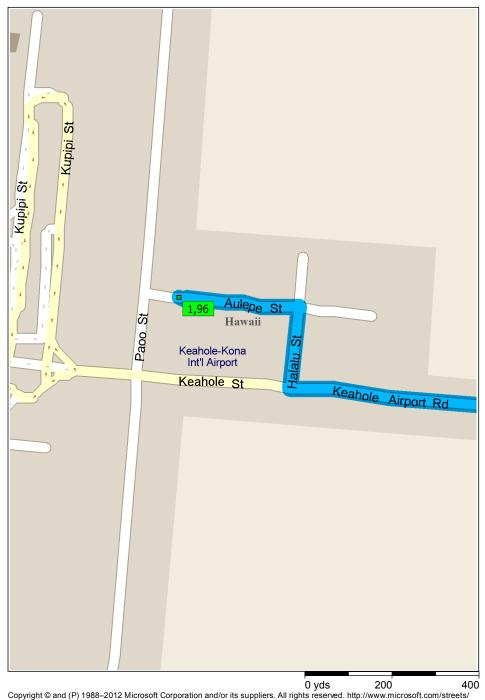
All rights reserved. Portions © Copyright 2012 by Woodall Publications Corp. All rights reserved.











11:14 AM 1152.4 mi Turn RIGHT (North) onto Halalu St for 0.1 mi towards Rental Car Return

11:15 AM 1152.5 mi Turn LEFT (West) onto Aulepe St for 0.2 mi

11:17 AM 1152.7 mi 96 Arrive Alamo-Kona Int'l [Aulepe St, Kailua-Kona HI 96740, United States, Tel: +(1)-808-3298896]